## Honeoye Lake Watershed Management Plan Executive Summary



This document was prepared for the New York State Department of State, Division of Coastal Resources with funds provided under Title 11 of the Environmental Protection Fund.

## Final Report October, 2007

Honeoye Lake Watershed Management Plan Full and Executive Summary Available at http://www.co.ontario.ny.us/planning/honeoye\_lk.htm

Prepared and Approved by the Honeoye Lake Watershed Taskforce

## Acknowledgements

State of New York Eliot Spitzer, Governor of the State of New York Lorraine A. Cortés-Vázquez, Secretary of State George Stafford, Director, New York State Department of State, Division of Coastal Resources Kevin Millington, Kenneth Smith, and Stephanie Wojtowicz, New York State Department of State, Division of Coastal Resources

Honeoye Lake Watershed Task Force Bonnie Drake, Canadice Phil Faber, Naples Al Favro, Bristol Dan Marshall, South Bristol Randy Pawley, Richmond Jack Starke, Chairman

Honeoye Lake Watershed Management Plan Technical Committee Don Bennett, Honeoye Valley Association Tom DeRue, Ontario County Soil and Water Conservation District Dr. Bruce Gilman, Finger Lakes Community College Terry Gronwall, Honeoye Valley Association Ed Jackson, Honeoye Valley Association Tim Jensen, Ontario County Planning Department Kevin Schultz, Ontario County Planning Department Jack Starke, Honeoye Lake Watershed Task Force Chairman

Princeton Hydro Dr. Steve Souza

Genesee / Finger Lakes Regional Planning Council Jayme Breschard, Planner Brian Slack, Senior Planner Andrew Stuart, Intern David Zorn, Executive Director

GIS maps provided by Kevin Schultz, Ontario County Planning Department. Infrared Map of Honeoye Lake provided by Underwater Technologies Inc. Charts and graphs provided by Jack Starke and Dr. Bruce Gilman. Cover photograph provided by William Banaszewski. Photographic illustrations contributed by William Banaszewski, Bill Gamble, Brigitte Klement Moyer, Stephen Lewandowski, and Jack Starke.

## INTRODUCTION

The Honeoye Lake Watershed Management Plan (HLWMP) focuses on the second smallest of the Finger Lakes of New York State. Honeoye Lake is located in the Western Finger Lakes region of New York State and considered part of the metropolitan area of the City of Rochester which is located 28 miles north of the lake (Figure 1).



FIGURE 1 – Location of Honeoye Lake in New York State

This document is divided into the following sections:

- INTRODUCTION
- WATERSHED CHARACTERIZATION
- WATER QUALITY CHARACTERIZATION
- RESTORATION AND MANAGEMENT RECOMMENDATIONS
- IMPLEMENTATION STRATEGIES
- SUMMARY CONCLUSION
- REFERENCE MAPS TABLES (Figures 2-5)

The major action items to implement the plan are included in the RESTORATION AND MANAGEMENT RECOMMENDATIONS section. The scientific data upon which these recommendations are based is included in the two previous sections. The HLWMP forms a framework to guide future decisions and provides a point of reference by which progress can be measured.

This document is a brief summary of the Full HLWMP of over 200 pages, which contains more extensive scientific information, an analysis of town regulations and best management practices as they relate to water quality protection, and a more detailed description of the implementation strategy.

#### Honeoye Lake Watershed Management Plan Executive Summary

Final Report - October 2007

## **Goals and Objectives**

Users of the lake have consistently expressed their concern regarding the negative effects of excessive aquatic macrophytes and algae blooms on recreational opportunities. Consistent with this observation, Honeoye Lake is listed on the New York State Department of Environmental Conservation's (NYSDEC) Priority Waterbody List as impaired due to water supply concerns relating to nutrients.

The overall goal of this HLWMP is the protection, restoration, and enhancement of water quality and living resources in the Honeoye Lake Watershed. The specific objectives are:

- To improve the water quality of Honeoye Lake
- To improve the quality of water resources in the Honeoye Lake Watershed
- To protect the Honeoye Lake Watershed's natural resources
- To identify challenges and barriers to water quality protection and to suggest means to overcome them
- To protect the high quality of life enjoyed by residents of the Honeoye Lake Watershed
- To improve water-dependent recreational opportunities
- To retain and attract business and improve local economic development opportunities
- To consider economic, social, and other incentives for water quality protection

## WATERSHED CHARACTERIZATION

## Watershed Characteristics

The watershed extends throughout six towns in two counties: the Towns of Bristol, Canadice, Naples, Richmond, and South Bristol in Ontario County and the Town of Springwater in Livingston County. The Honeoye Lake shoreline lies entirely within the Towns of Canadice and Richmond. Figures 2-5 in the Reference section summarize characteristics of the watershed and lake.

Thirty-five streams, perennial and intermittent, are indicated on USGS Topographic Maps as tributaries to Honeoye Lake. The watershed of Honeoye Lake is divided into ten sub-watersheds. This subdivision of the watershed area is used to study the runoff into the lake in order to identify specific areas needing management. The Honeoye Inlet is by far the largest of these tributaries, draining 43% of the total Honeoye Lake Watershed. It is also more complex than the other streams, in that a number of branched streams pass through an 837 acre wetland before entering the lake at multiple locations.

#### Land Cover

Land cover consists of two types: natural community types (forests, swamps, ponds, etc.), and cultural community types (homes, roads, farms), in which the natural community has been modified for human use. Natural community types account for 82.2% of the total watershed land area. Of this the largest component is second-growth forests comprising 73.3% of the watershed. Cultural cover types total 17.8%.

Four wetlands of over a thousand acres are significant to the health and management of Honeoye Lake and its watershed, with the largest being an 837 acre freshwater wetland immediately south of the lake. Wetlands exist at the interface of aquatic and terrestrial ecosystems. They play important roles in protecting water quality and providing valuable fish and wildlife habitat. Wetlands are protected by both state (NYSDEC) and federal (US Army Corps of Engineers) regulations.

In addition to the protected wetlands, there are 4,638 acres (20.4% of watershed land area) that are in conservation ownership in Harriet Hollister Spencer State Park, Nature Conservancy properties, NYSDEC Wildlife Management Area, Finger Lakes Land Trust's Wesley Hill Nature Preserve, Cumming Nature Center, and Finger Lakes Community College Muller Field Station. Conservation ownership is often a partnership between the public and private sector, with a goal of wise resource management. Conservation ownership has been increasing in recent years.

### Land Use

The Honeoye Lake Watershed is relatively sparsely populated with a population of 2,772 according to the 2000 census in a land area of 36.7 square miles. This produces a population density of about one person per 11 acres. The summer population has been estimated at 4,500.

Of the cultural cover types, which comprise only 17.8% of the watershed, the largest contributors are mowed residential lawns (5.9%), conifer plantations (5.2%), and cropland (4.3%). The watershed land area used for agriculture, which can be a major contributor to water quality degradation, is quite low compared to the other Finger Lakes.

The Honeoye Lake shoreline is fully developed. The lot density produced by 650 cottages and homes on 10.6 miles of shoreline is an average of 86 feet per property. For comparison, on

Canandaigua Lake the overall average is 122 feet per property. In total there are about 1,000 structures near the shoreline (including 235 in the Honeoye Lake Park and 80 mobile homes at Honeoye Valley Park) that have direct lake frontage or lake access.

A 2002 survey identified about 1,100 power boats, including jet skis and a mix of inboard and outboard engines. Based on the fleet mix of other Finger Lakes, it is estimated that an additional 425 sailboats, canoes, and sailboards would also be based on Honeoye Lake—for a total of 1,525 resident boats. In addition visitors can launch up to 100 boats on busy days.

The value of lakefront and lake access parcels in the towns of Richmond and Canadice represent a significant portion of the two town's 2003 total residential property assessment (Table 1). Any real or perceived change in Honeoye Lake's water quality—for better or worse—will have major impact on the tax base of these towns.

Town	Lake and Lake	% of Town's	% of Towns	% of Towns
	Access Parcels	Parcels	Total Residential	Total Residential
	Value	r aiceis	Land Value	Assessed Value
Richmond	\$86.6 million	37	57	43
Canadice	\$44.7 million	26	57	41

Table 1- Summary of 2003 Residential Property Assessment for Richmond and Canadice

## Living Resources

Many fish and wildlife are influenced by the tributaries and wetland habitats in a watershed community. The Honeoye Lake Watershed provides a unique habitat that relates directly to the diversity of species found within it.

The watershed currently supports a large population of white-tail deer, muskrats, rabbits, and gray squirrels. Black bear are also present in the watershed. River otters and turkeys have been reintroduced, and the turkey population is increasing. Eagles sometimes visit Honeoye Lake from their nests near Hemlock Lake. Populations of red-tailed hawks, great horned owls, turkey vultures, snapping turtles, various ducks and Canada geese remain stable. Loons visit Honeoye Lake during migration but do not stay to reproduce. Relatively small populations of beaver remain in the vicinity of Honeoye Lake.

The fish population in Honeoye Lake includes 27 different fish species. It supports an excellent warm water fishery featuring walleye, largemouth and smallmouth bass, perch and other panfish. Large numbers of walleye fry have been stocked from 1953 to the present to maintain that fishery. The bass maintain their populations through natural reproduction.



FIGURE 6- Honeoye has a healthy and stable fish population

## WATER QUALITY CHARACTERIZATION

## Water Quality Classifications

The New York State Water Quality Standards are the foundation for the State's water pollution control and water quality protection efforts. These standards provide the specific criteria for the management and protection of New York's waters and for Honeoye are as follows:

- Honeoye Lake is classified as "AA" by the NYSDEC, appropriate for water supply
- The tributary streams to Honeoye Lake are classified as "C," appropriate for contact
- Honeoye Lake is currently listed on the NYSDEC Priority Waterbody List as impaired due to water supply concerns relating to nutrients

## Thermal Stratification, Mixing and Dissolved Oxygen

Smaller lakes like Honeoye reach higher temperatures in the summer than the larger lakes but lose heat rapidly in the winter. Unlike most of the Finger Lakes, Honeoye Lake seldom stratifies in the summer and does so only temporarily and weakly due to its relatively shallow depth and exposure to wind-induced mixing (Figure 7). A strong wind is enough to mix the whole lake, which results in uniform water temperatures throughout.

Saturation levels of dissolved oxygen in Honeoye Lake depend on water temperature and are often near 100% at the surface (Figure 8). However, during periods of calm weather the deep waters have the potential to become hypoxic (low dissolved oxygen) or anoxic (no dissolved oxygen) which is important with respect to the release of internal nutrients and is discussed in a later section.

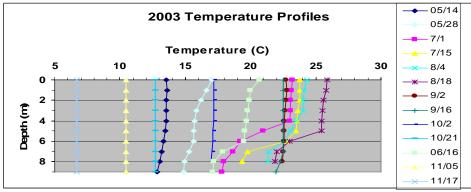


FIGURE 7- Water Column Temperature Profile

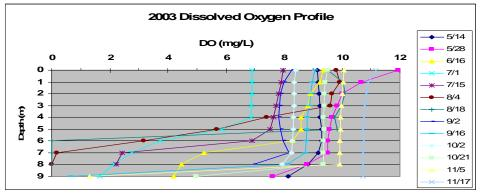
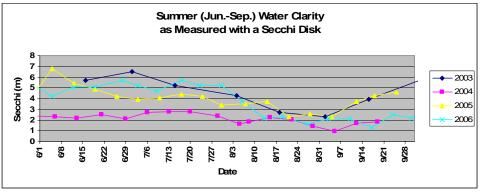


FIGURE 8- Water Column Dissolved Oxygen Profile

## Water Clarity

The clarity of a waterbody is influenced by many factors, including true color and suspended particles. Honeoye Lake's average summer readings for clarity have historically ranged between 3 and 4 meters as measured with a Secchi disk. Honeoye Lake's water has become increasingly clear since the 1970's, first under the influence of the 1973 statewide phosphorus detergent ban, second the interception of nutrients bound for the lake by the 1978 perimeter sewer, and finally by the influence of filter feeding zebra mussels (first detected in 1998) who remove phytoplankton (microscopic aquatic plants) from the water column. Figure 9 illustrates the late summer reduction in clarity due to algae blooms followed by fall clearing.



**FIGURE 9- Summer Water Clarity** 

## **Chemical Characteristics**

The growth of plants, either rooted macrophytes or phytoplankton, depends on many factors including nutrients, sunlight and temperature just as for land based plants. There are many different nutrients required for plant growth but nitrogen and phosphorus are two of primary importance. The primary productivity of Honeoye Lake, like that of most freshwater lakes in New York State, is usually limited by the supply of phosphorus.

### **External Sources of Macronutrients**

Land uses commonly associated with nutrient enrichment, such as agricultural, industrial, commercial, and high density residential, are not common in the watershed, except for the high density shoreline residences. Most of the external sources of nutrients flow into the lake from streams or directly from the shoreline.

High phosphorus levels are to be expected during high flow events, since phosphorus binds with soil particles being carried in the stream flow. Generally, the highest in-stream nutrient concentrations occur during storm events which coincide with elevated concentrations of total suspended solids.

### **Internal Sources of Macronutrients**

Phosphorus is released from lake's bottom sediments into the water column in deeper areas of the lake under conditions of low oxygen levels caused during periods of stratification discussed earlier. The following figures show that concentrations of total phosphorus are significantly higher in water collected from depths of greater than seven meters than those from the surface (Figure 10). Nearly half of the lake is over seven meters in depth. Anoxic conditions have been detected in the deeper waters of Honeoye Lake, especially during periods of summer calm. The

actual amount of phosphorus released from the lake's sediments and recycled into the water column is dependent on the duration of the anoxia and the extent of the affected bottom area. The effect of anoxic conditions on the two August dates is clearly shown with high levels of phosphorus near the bottom.

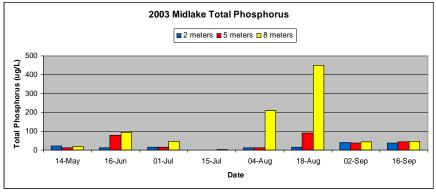


FIGURE 10- Mid-lake Phosphorus Level with Depth

## Nutrient and Hydrologic Model

Since there is insufficient measured data to estimate inflow into the lake and the relative importance of external and internal sources of nutrients, a mathematical model was generated that estimated water inflow and the external and internal nutrient sources. Using precipitation and land cover data the model estimates that 43 % of the inflow on an annual basis comes from the largest subwatershed, Honeoye Inlet (Table 2). Using estimated inflow and characteristics of the lake bottom sediment, the sources of nutrients and suspended solids from both internal and external sources on an annual basis is summarized in Table 3.

Sub-Watershed Name	Sub-Watershed Area (Acres)	Annual Runoff Volume (m <sup>3</sup> x 10 <sup>6</sup> ) (%)
North Shore DD*	64	0.12 (0.2)
Times Union Creek	651	1.24 (2.7)
Pinewood Hill DD	832	1.58 (3.4)
Bray Gully	1,165	2.21 (4.7)
East Shore DD	2,387	4.53 (9.7)
Briggs Gully	3,140	5.96 (12.8)
Honeoye Inlet	10,676	20.30 (43.6)
Canadice Corners DD	1,273	2.42 (5.2)
Affolter Gully	1,585	3.01 (6.5)
West Shore DD	919	1.74 (3.7)
Precipitation on Lake	1,805	3.43 (7.4)
Grand Total	24,497	46.54 (100.0)

**TABLE 2-** Total Yearly Inflow by Subwatershed

#### Honeoye Lake Watershed Management Plan Executive Summary

Final Report - October 2007

External Loading Sources	kg TP / year	kg TN / year	kg TSS / year
Watershed Loading	2,546.7	32,450.5	5,606,506.9
Septic Loading	168.2	6,287.9	0.0
Atmospheric Over Watershed	182.6	7,304.8	298,848.4
Atmospheric On Lake Surface	20.0	177.8	22,091.9
Canada geese	324.0	5,640.0	0.0
Total External Load	3,241.5	51,861.0	5,927,447.2
Internal Loading Sources	kg TP / year	kg TN / year	kg TSS / year
Anoxic Sediment	1,652.0	0.0	0
Oxic Sediment	340.0	0.0	0
Plant Decomposition	110.0	512.6	0
Zebra Mussel Decomposition	116.0	1,039.0	0
Load Reduction Due to Harvesting	-45.7	-292.3	0
Total Internal Load	2,172.3	1,259.3	0
Total Annual Loading	5,414.8	53,120.3	5,927,447.2
Nitrogen : Phosphorus Ratio		9.8:1	

TP- Total Phosphorus TN- Total Nitrogen TSS- Total Suspended Solids **Table 3 – Summary of Internal and External Nutrient and Sediment Loading** 

Table 3 shows that internally generated phosphorus from the anoxic sediment accounts for about 30% of the total phosphorus loading on an annual basis. However, it can account for approximately 90% of the lake's summer total phosphorus load. This is because most of the lakes internal load comes from anoxic sediments that occur in the summer. This is due to a significant portion of the lake bottom becoming stratified and dissolved oxygen is depleted in the deeper reaches of the water column. At this same time of year stream flows and associated external phosphorus loadings are minimal. As a result, during the late summer the combination of minimal inflow from streams, low hydraulic flushing, a large influx of internally regenerated phosphorus, warm water temperatures and intensified sunlight, the lake's productivity peaks. These conditions consistently foster late summer algae blooms that vary in their intensity from year to year.

### **Biological Characteristics**

Photosynthetic activity in the lake is important as a food source for other species and as a source of dissolved oxygen.

The summers of 2002 and 2006 produced a heavy crop of blue-green algae (cyanobacteria). Several factors including temperature, rainfall, and the presence of zebra mussels may be significant. Zebra mussels have been known to consume some species of algae while rejecting others, such as cyanobacteria.

Measurement of chlorophyll-a is used to estimate algal abundance. Algal abundance exhibits a large amount of variability dependent on location and time of year. However the data does show increasing algal blooms in late summer through early fall as shown in data collected by the NYSDEC (Figure 11).

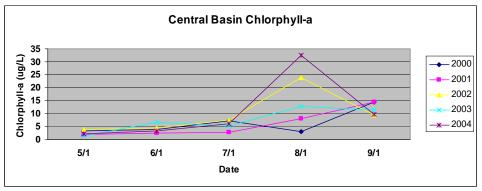


Figure 11- Estimate of Summer Algal Abundance

## **Aquatic Macrophytes**

An inventory of the macrophytes in Honeoye Lake was performed in 1984, 1994 and 2004. The increase in water clarity in Honeoye Lake between 1984 and 2004 has allowed the expansion of weedbed communities into greater depths. All species have not increased at the same rate; plants able to colonize in deep water and grow fast in the early spring have been more successful.

This increase in weedbeds into deeper waters is apparent in Figure 12. There has been little change in weedbed density in vegetated sites, but the total weedbed biomass has increased due to the colonization of plants into deeper waters.

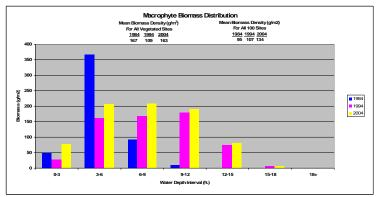


FIGURE 12- Macrophyte Biomass Distribution with Water Depth

Twenty-seven different species of plants have been identified in the three fall sampling events in 1984, 1994, and 2004. There is no single dominant species. Eelgrass and coontail have been in the top three in relative abundance in each of the years. Eurasian milfoil has shown the greatest variability with 2.9% relative dominance in 1984 increasing to 53.7% in 1994 and falling to 13.5% in 2004. In 2004, aquatic plant communities were rich in species, with no particular plant dominant in biomass.

## Weed Harvesting Program

A near-shore weed harvesting program to enhance recreational access to the lake was initiated in 1987. Between 1987 and 2004, at the rate of about 450 wet tons per year, the harvesting program has removed 8,400 tons of weeds from Honeoye Lake, including the nutrients bound in their tissues. Lake researchers, while acknowledging that weed harvesting has not been effective by itself in diminishing the weedbeds, have recommended continuation and intensification of harvesting. The operation of the harvester is beneficial because it removes plants and nutrients

while providing improved recreational access to the lake for shoreline residents with no appreciable environmental risk

### Zebra Mussels

The zebra mussel (Figure 13) is a small bi-valved mollusk originally from Eastern Europe that was brought first to the Great Lakes and subsequently colonized most of the Finger Lakes.

The first zebra mussel was discovered in Honeoye Lake in 1998. They first populated the nearshore areas with a substrate suitable for forming attachments. They subsequently moved into deeper waters where in many cases their only supports are the stems of rooted aquatic plants. The zebra mussels colonize depths down to 4 meters in Honeoye Lake, with larger mussels found in shallower water which have rockier substrates suitable for long term survival. Zebra mussels have likely contributed to the increase in water clarity observed during this period in Honeoye Lake. Due to their high densities and because they are filter feeders on phytoplankton, they can affect clarity in the short-term by removing plankton from the water column. The resulting reduction in a lake's primary production can have major negative impacts on a lake's food web.

It is believed that the presence of zebra mussels play a role in Honeoye Lake's internal phosphorus dynamics. The seasonal die-off and decomposition of large numbers of zebra mussels may provide a phosphorus boost to algae blooms. The bacterial decomposition of such organic material leads to the regeneration of organic forms of phosphorus readily usable by cyanobacteria. This "annual pulsing" of organic phosphorus may contribute to the intensification of blue-green algae blooms.



FIGURE 13- Zebra Mussels

## **RESTORATION AND MANAGEMENT RECOMMENDATIONS**

Protection and management recommendation focus on measures that stakeholders of the watershed can implement to aid in reducing pollutant loads into Honeoye Lake. These recommendations include proactive measures that can be undertaken by community residents, municipal employees, and local organizations to reduce the pollutant loads generated on the lands within the watershed and reduce the need for intensive structural measures to remove pollutants.

An assessment of local laws of towns in the Honeoye Lake Watershed was performed as it relates to water quality protection. It included a review of town's comprehensive plan, zoning, subdivision regulations and a detailed assessment of "best management practices" (BMP). This assessment of local regulations and practices resulted in several recommendations to minimize erosion including:

- Incorporation of some aspects of recent changes in Federal and state laws with regard to Phase II Stormwater Regulations
- Review need for adoption of a Forestry Regulation
- Consider use of mandatory setbacks from streambanks and shorelines
- Identification and mapping of wetlands less than 12.4 acres and the need for special zoning to protect these areas
- Consider need for adoption of environmental protection overlay districts to protect environmentally sensitive aquatic areas

The protection and management recommendations described fall into the following categories:

- Habitat recommendations including wetland restoration and riparian zone management
- Educational and outreach recommendations including community outreach materials, homeowner stewardship programs, municipal employee educational programs, and school educational programs
- Point and non-point source management and pollution control recommendations including monitoring, structural control actions, non-structural actions, and land use regulations

Prioritization of action items is based upon placing the highest priority on action items focused on reducing the flow of nutrients into the lake. This is consistent with minimizing the two most serious problems of excessive macrophytes and algae blooms expressed by lake users in previous public opinion surveys and also that Honeove Lake is listed on the NYSDEC Priority Waterbody List as impaired due to water supply concerns relating to nutrients. Since nutrient enrichment is highly correlated with erosion of soil particles into the lake, most of the action items ranked high are related to erosion prevention from a number of sources: streambanks, highways, major tributaries, development, and forestry. Other high priority action items are related to monitoring and scientific study into the source of nutrients and planning related to macrophyte management. It is hoped that high priority action items will be acted upon within five years, as funding allows. Medium priority is assigned to those action items which, while important, are not as vital as the high priority action items and may take longer to complete. Long Term priority action items are assigned to those action items that are ongoing and/or related to potential pollution problems that are not common in the Honeove Watershed such as mines, landfills, bulk storage facilities, spills, and agriculture. Figure 14 shows some examples of sources of erosion common to Honeoye Lake.



Highway Maintenance Erosion




Figure 14- Known Sources of Erosion Affecting Honeoye Lake

Table 4 is a list of all action items that have been identified to protect the Honeoye Lake watershed. For each action item a priority, estimated cost, source of funds and the agency with primary responsibility is identified. The section numbering is the same as in the Full Honeoye Lake Watershed Management Plan.

## **TABLE 4- Action Items**

## 6.1 Habitat Protection and Management Recommendations

		6.1 Ha	abitat Protection a	and Managemen	t Recommendations
Pollution			Estimated	Source of	Responsible
Prevention	Priority	Feasibility	Cost (\$)	Funds	Agency
Actions			0031 (\$)	Tunus	Agency
6.1.1: Wetland Rest	oration				
1. Inventory all	Medium	Requires	20 acres per	OCSWCD,	OCSWCD
wetlands in		technical	year at	NYSDEC	
watershed to		expertise.	\$5,000/acre		
establish priorities.					
Restore degraded					
wetlands based on					
watershed-wide					
analysis of potential					
benefit to water					
quality, habitat, and					
hydrology.					
6.1.2: Riparian Zone				T	
2. Conduct field	High	Utilize agency	?	HLWTF	OCSWCD,
survey to identify		staff to conduct			HLWTF
and prioritize the		field survey.			
most severely					
eroding streambanks					
and shorelines.					
3. Where feasible,	High	Costly and	?	MUNI,	OCSWCD
restore severely		difficult in many		OCDPW	
eroding streambanks		locations. Grants			
and shorelines.		are possible.			
4. Identify	High	Grants are	?	MUNI,	OCSWCD
opportunities		possible.		Grants	
whereby stormwater					
management					
structures could be					
installed or					
stormwater					
biotreatment areas					
could be					
constructed.					

## 6.2 Education and Outreach Recommendations

			6.2 Educ	ation and Outread	ch Recommendations			
<b>Pollution Prevention</b>	Driority	Foosibility	Estimated	Source of	Responsible			
Actions	Priority	Feasibility	Cost (\$)	Funds	Agency			
6.2.1: General Waters	6.2.1: General Watershed Education							
5. Educate residents	High	Cornell	\$1,000	Grants, CCE	HVA, CCE,			
on a "lake-friendly"	-	Cooperative			OCSWCD			
lawn program to		Extension (CCE)						
reduce nutrient input to		and lawn care						

# Honeoye Lake Watershed Management Plan Executive Summary Final Report – October 2007

		6.2 Education and Outreach Recommendations				
<b>Pollution Prevention</b>	Priority	Feasibility	Estimated	Source of	Responsible	
Actions	Thomy	reasibility	Cost (\$)	Funds	Agency	
the lake and perform		professionals may				
survey of resident		be willing to assist				
practices. Provide &		in this program.				
promote use of zero						
phosphorus fertilizer.						
6. Educate riparian	High	Could be	\$500	MUNI	OCSWCD, HVA	
property owners about	mgn	accomplished by	φ500	MOIN	0001100,1111	
proper management of		volunteers.				
streambanks and		, ordineers.				
shoreline to minimize						
erosion.						
7. Provide education	High	Use available OC	<\$500	Grants	OCSWCD,	
for municipal officials		SWCD and CCE			NYSDEC,	
on erosion control and		programs.			HLWTF	
stormwater						
management options.						
8. Conduct training	High	Use available OC	<\$500	OCSWCD	OCSWCD	
session for highway		SWCD program.				
superintendents on						
recommended BMPs						
for road maintenance.						
Develop a written						
inspection and						
maintenance plan						
intended for use by						
highway department						
employees for the						
efficient management and maintenance of						
highway-related						
facilities.						
9. Conduct training	High	Use available OC	<\$500	OCSWCD	OCSWCD	
session for highway	ing.	SWCD program.		0051102	0001100	
superintendents on		Strop program				
recommended winter						
road de-icing						
practices.						
10. Educate septic	Medium	Direct mailing of	\$1,000	OCSWCD	OCSWCD,	
system owners and		CCE Septic System			HLWTF	
promote regular septic		Maintenance Guide				
system maintenance.		and provide				
		periodic seminars.				
11. Educate	Medium	Through OC	<\$500	OCSWCD	OCSWCD,	
contractors, installers,		SWCD and Code			NYSDOH	
and pumpers on NYS		Enforcement				
DOH design and		Association				
construction standards.		seminars.				

## Honeoye Lake Watershed Management Plan Executive Summary

Final Report – October 2007

12. Educate the public	Medium	Basic information	?	?	FLCC,
about the effect of		is available but			SUNYESF
development in		needs to be			
floodplains.		distributed.			
6.2.2: Develop, Publis	h, and Dist	ribute Materials			
13. Develop and	Medium	Educational	<\$500	CCE	CCE, HVA
promote a "lake-		materials are			
friendly" lawn		inexpensive and			
pesticide program.		effective.			

Pollution Prevention Actions	Priority	Feasibility	Estimated Cost (\$)	Source of Funds	Responsible Agency
6.3.1: Nutrients			0031 (\$)	Tunus	Ageney
14. Develop Macrophyte Management Plan according to DEC guidelines considering all forms of macrophyte management.	High	Use NYS defined guidelines.	<\$1,000	Towns of Canadice & Richmond, Grants	HLWTF, Consultant
15. Manage excessive macrophytes with weed harvesting until the WMP is completed.	High	Existing program to be enhanced.	\$75,000 per year	Towns of Canadice & Richmond, FL-LOWPA	Towns of Canadice & Richmond
16. Expand the tributary sampling program to assess the actual contribution of streams and direct drainage areas to the lake's overall nutrient budget under baseline and storm conditions.	High	This is a standard sampling program done on numerous Finger Lakes.	\$6,000	HLWTF, Grants	HLWTF
17. Evaluate nutrient sources from highways, shoreline and streambanks.	High	The magnitude of nutrient loading from highways, shoreline, and streambanks is unknown and needs to be quantified.	\$1,500	OC SWCD	OCSWCD, OCDPW, MUNI
18. Institute a monitoring program to evaluate the effectiveness and longevity of the alum treatment performed in 2006-2007.	High	Use standard water quality testing.	\$1,000 per year for 5 years (\$5,000)	Towns of Canadice & Richmond, HLWTF	HLWTF
19. Investigate the condition of the 450 private wastewater (septic) treatment systems in the watershed and their role as a source of nutrients.	Medium	A survey of septic system owners is required to determine type of action (educational/ regulatory).	\$1,500	OCSWCD	OCSWCD, HLWTF

6.3 Point and Nonpoint Source Management and Control Recommendations

Pollution Prevention	Priority	Feasibility	Estimated	Source of	Responsible
Actions	- T	- The share 1	Cost (\$)	Funds	Agency
20. Investigate effect of	Long	Technical expertise	\$1,000	HLWTF	HLWTF
zebra mussels and other	Term	required.			
invasive species on					
nutrient loading.	_				
21. Investigate potential	Long	NYS DEC	<\$500	OCSWCD	OCSWCD
point sources of nutrient	Term	supervision of			
discharge, such as		SPDES permits is			
SPDES permit holders		inadequate and			
and the perimeter sewer.		should be augmented			
	_	by local action.			
22. Encourage farmers	Long	Participation in AEM	<\$500	OCSWCD	OCSWCD
to participate in	Term	is best achieved by			
Agricultural		farmers talking to one			
Environment		another.			
Management (AEM)					
programs.					
6.3.2: Onsite Wastewat		ns (Septic)			
23. Develop a uniform	Medium	Encourage towns to	<\$500	MUNI	MUNI, HLWTF
and cooperative		adopt model			
approach to septic		"Uniform Onsite			
system regulation and		Wastewater			
inspection in watershed		Treatment			
municipalities.		Regulation".			
24. Develop a schedule	Medium	Requires towns to	Fee to owner	MUNI	MUNI, HLWTF
of septic system		adopt regulation.			
inspections for those		1 0			
systems within 200 feet					
of a lake or stream.					
25. Develop local	Long	Feasible with	<\$500	HLWTF	HLWTF
database of SPDES	Term	volunteer effort.			
permits with the					
assistance of the					
NYSDEC.					
26. Arrange more	Long	Work with the	<\$500	OCSWCD	NYSDEC,
frequent inspections of	Term	NYSDEC to enhance			HLWTF
SPDES permitted		oversight efforts.			
facilities.					
6.3.3: Forestry				<u> </u>	
27. Adopt Timber	High	Requires adoption of	Time	MUNI	MUNI, HLWTF
Harvest Regulations at	111511	regulation by towns.		110111	
the town level. Require		regulation by towns.			
pre-harvest planning and					
project inspection by a					
trained inspector.					
28. Promote	Medium	Promotional costs	<\$500	HLWTF	HLWTF
	wiediuiii	only.	_φ300		
narticination in avisting			1	1	1
participation in existing					
participation in existing State and Federal Forest Stewardship Programs.					

6.3 Point and Nonpoint Source Management and Control Recommendations

Pollution Prevention		0.5 FOIRT AND NOTPO	Estimated	Source of	Responsible
Actions	Priority	Feasibility	Cost (\$)	Funds	•
29. Promote the use of	Medium	Cooperation with	<\$500	NYSDEC	Agency NYSDEC,
Forest Harvest Best	Wiculum	NYS DEC to	<\$500	NISDEC	OCSWCD
Management Practices		promote their BMPs			OCSWCD
(BMPs) by loggers.		via training sessions.			
6.3.4: Streambank/Sho	oreline Fro				
<i>30. Maintain lake outlet</i>	High	Standard construction	\$10,000	Towns of	Towns of
weir.	8	project	+,	Canadice &	Canadice &
		FJ		Richmond	Richmond
31. Adopt municipal land	High	Time-consuming but	?	MUNI, Grants	MUNI
use regulations to	U	lasting once in place.		,	
minimize peak flows in					
watershed streams and					
avoid shoreline erosion.					
32. Encourage	High	Costs to landowners	?	MUNI,	MUNI, OCDPW
development or		involved but feasible.		OCDPW,	
maintenance of				Property Owner	
vegetative filter strips to					
protect stream corridors					
and shorelines.					
33. Investigate lake	Medium	Will require	?	?	HLWTF,
drainage hydrology		hydrological study of			OCSWCD
including effects of outlet		the lake.			
width, weir, wetlands,					
and other downstream					
issues.					
6.3.5: Development	TT' 1		m.	МЛЛИ	NYCDEC
34. Municipalities	High	NYS Model Local	Time	MUNI	NYSDEC,
recognize Phase II		Law.			G/FLRPC, OCSWCD
Stormwater Regulations within local laws and/or					UCSWCD
adopt the full NYS					
Sample Local Law to					
minimize erosion.					
35. Planning boards	High	Requires action by	Time	MUNI, Grants	MUNI, OCPD,
review of the adequacy	mgn	towns in watershed.	Time	Morti, Orants	HLWTF
of municipal land use		towns in watershed.			
regulations to minimize					
erosion.					
36. Municipalities	High	Requires review of	Time	MUNI	MUNI
evaluate current	0	existing regulations			
minimum setback and		by Planning Boards.			
bulkhead/breakwall					
standards for new					
structures along the					
shoreline.					

6.3 Point and Nonpoint Source Management and Control Recommendations

# Honeoye Lake Watershed Management Plan Executive Summary Final Report – October 2007

<ul> <li>37. Address the congestion of development within 200 feet of the shoreline by requiring appropriate building standards.</li> <li>38. Watershed towns should work together on</li> </ul>	Medium Medium	A difficult, time- consuming task without precedent in the Finger Lakes. Needs planning consultant. Requires technical expertise.	\$7,500 \$5,000	MUNI, OCPD OCWRC, HLWTF	MUNI, OCPD FLCC
an Open Space Inventory to identify environmentally sensitive and undeveloped lands requiring protection.					
39. The Towns of Richmond and Canadice should review their Comprehensive Plans to coordinate land use zoning for the protection of water.	Medium	Requires cooperation between towns.	\$15,000	Grants, MUNI	MUNI, OCPD, HLWTF
40. Provide consistent, uniform enforcement of existing land use regulations.	Medium	Feasible, but training and educational needs are ongoing.	?	MUNI	OCPD, MUNI
6.3.6: Recreational Use			I ·		
41. Provide community education on need for a docking and mooring regulation.	High	Could be used to control keyhole development and placement of docks.	Time	HLWTF	MUNI, HLWTF
42. NYS OPRHP connect existing restrooms to the sewer and determine needs for other improvements at the public boat launch.	Medium	Requires commitment from NYSOPRHD	?	Grant, NYSOPRHP	NYSOPRHP
43. Encourage use of fuel efficient low pollution boats.	Medium	Educational effort.	<\$500	HLWTF, HVA	HLWTF, HVA
44. Promote increased enforcement of existing boating regulations.	Medium	Patrols by OC Sheriff and NYDEC are on- going.	Existing Additional cost unknown	OC SHERIFF, NYDEC	OC SHERIFF, NYDEC
45. Examine boat speed regulations, especially near-shore, to diminish shoreline disturbance.	Medium	Investigate need for special Navigation Laws such as those on Canandaigua and Keuka Lakes.	Time	HLWTF, HVA	HLWTF, OCSWCD, HVA
46. Determine impact of prop wash on bottom sediments.	Long Term	Feasible engineering study.	\$1,500	HLWTF	FLCC, HLWTF

# Honeoye Lake Watershed Management Plan Executive Summary Final Report – October 2007

6.3.7: Agriculture					
47. Encourage farmers to participate in federal, state and local programs that use the principles of AEM.	Medium	Requires public relations efforts by the pertinent officials, OC SWCD, or HLWTF.	\$50,000	EPF	OCSWCD, HLWTF
48. Use database of farmers in the watershed for contact on environmental issues.	Medium	Feasible with existing agency staff.	<\$500	OCSWCD	OCSWCD
49. Cooperate with nonprofit organizations such as the American Farmland Trust, Finger Lakes Land Trust and The Nature Conservancy on programs to ensure future agricultural uses.	Long Term	Requires outreach to farmers in the watershed by municipal and county government.	<\$500	MUNI	OCSWCD, MUNI
6.3.8: Pesticides	I.	<b>F</b>	1		
50. Promote use of hazardous waste clean- up day, which already exists in Ontario County, for safe disposal pesticides and other toxic materials.	Medium	Expensive for the county but is an existing program.	<\$500	OCDPW	OCDPW, HLWTF
51. Promote the use of Integrated Pest Management (IPM) for agriculture, homeowners, and institutions to target appropriate pest species, choose proper pesticides, and apply chemicals safely.	Long Term	Could develop appropriate standards.	<\$500	CCE	CCE, OCSWCD, HLWTF
52. Institute periodic testing for pesticides as part of the stream sampling.	Long Term	Individual tests for very low levels of pesticides and their metabolites are expensive.	\$3,000	Grant	HLWTF
53. If necessary, develop independent IPM standards for the watershed.	Long Term	The local CCE office can provide technical assistance.	<\$500	Grant	HLWTF, CCE, MUNI
54. Investigate Cornell Cooperative Extension Home-A-System program for developing less toxic households.	Long Term	Has been used on Seneca Lake, with good results.	<\$500	HVA	HLWTF, HVA

	-		<b>****</b>	0.000000	0.000000
55. Encourage	Long	Promote an already	<\$500	OCSWCD	OCSWCD,
watershed farmers to use	Term	existing program.			HLWTF
the Agricultural					
Environmental					
Management (AEM)					
program that offers					
technical and financial					
assistance to farmers					
working to utilize					
pesticides properly.					
6.3.9: Salt Usage and S			1		1
56. Conduct annual	Medium	Low cost and feasible	<\$500	HLWTF	HVA, HLWTF,
survey of salt used in		but needs volunteer			G/FLRPC
municipalities and		effort.			
publicize results.					
57. Towns store and use	Medium	Potential savings to	?	MUNI	HLWTF, MUNI,
deicing materials in an		towns.			OCDPW
environmentally sound					
manner.					
58. Purchase and install	Medium	Feasible, cost of	\$1,000	Grants	MUNI, OCDPW,
sensible salting highway		signs \$50 each.			HLWTF
signs.		-			
59. Monitor salt	Medium	Small additional cost.	?	HLWTF	FLCC, HLWTF
concentrations in					
tributaries during stream					
sampling program.					
60. Promote sensible	Medium	Promotional effort.	<\$500	MUNI	HLWTF, MUNI,
winter driving with less					OCDPW
salt.					
6.3.10: Spills			•		
61. Purchase	Long	Feasible and effective	<\$500	HLWTF, HVA	HLWTF, MUNI
decals/magnets with	Term	in promoting		,	,
Spills Reporting numbers		reporting.			
listed and distribute to					
highway departments,					
truckers, and farmers.					
62. Map the types and	Long	Analysis of existing	\$1,500	Grants	NYSDEC,
contributing factors to	Term	NYSDEC data	+ = ,= 0 0		HLWTF
spills recorded in					
NYSDEC databases to					
identify pertinent					
preventive measures.					
63. Use the maps and	Long	Feasible, some costs	\$2,000	?	HVA, HLWTF
analysis to educate	Term	for educational	+=,000		
actual and potential		materials.			
spillers about prevention.					
64. Develop local	Long	Determine who in the	<\$500	?	HLWTF,
notification procedure.	Term	watershed should be			NYSDEC
nongreation procedure.	10111	notified.			
65. Develop local	Long	Determine who	\$500	MUNI	HLWTF,
os. Develop weu			ψ500		-
database of spills with	Term	would keep the			I NYNDEI
database of spills with assistance of NYSDEC.	Term	would keep the database up to date.			NYSDEC

# Honeoye Lake Watershed Management Plan Executive Summary Final Report - October 2007

6.3.11: Bulk Storage Fa	cilities				
66. Establish an inventory of bulk storage facilities by location, type and quantity of materials stored.	Long Term	Inexpensive and could be handled by county agency staff.	<\$500	?	NYSDEC, OCPD
67. Create a spills notification procedure for notification of the appropriate local responder.	Long Term	Requires creating a procedure.	\$1,000	?	NYSDEC
68. Determine the effect, if any, of natural gas storage wells.	Long Term	Will need technical expertise.	?	?	NYSDEC
69. Establish an inventory of bulk storage facilities by location, type, and quantity of materials stored.	Long Term	Inexpensive and could be handled by county agency staff.	<\$500	?	NYSDEC, OCPD
6.3.12: Landfills, Dumps	and Ina	ctive Hazardous Was	te Sites		
70. Survey landfill locations, dates of operation, types of material deposited, and vulnerability to water resources.	Long Term	May require specialized consultant assistance.	\$10,000	EPF Grant	HLWTF
71. Investigate landfill leachate, if present, through an intensive engineering study.	Long Term	Technically difficult and may be expensive.	?	?	HLWTF, NYSDEC
72. Develop an engineering study for proper landfill closure.	Long Term	Technically difficult and would require an engineer experienced in landfill closures.	\$25,000 / site	?	HLWTF
73. Conduct water quality tests in vicinity of landfills as part of the stream monitoring program.	Long Term	Requires chemical testing	\$500	Grants	HLWTF
74. Develop local database on landfill sites with NYS DEC assistance.	Long Term	May require computer and software.	\$1,000	?	NYSDEC, HLWTF
6.3.13: Mined Lands	x	<b>D</b> 111 1	¢500		
75. Create an inventory of permitted and non- permitted mines in the watershed. Prioritize and rank mines for potential to pollute surface and groundwater and share information with regulatory officials.	Long Term	Feasible and necessary first step.	<\$500	?	HLWTF, NYSDEC

#### Honeoye Lake Watershed Management Plan Executive Summary

Final Report - October 2007

76. Share information	Long	Develop procedure.	<\$500	?	HLWTF
on mines with regulatory	Term				
officials (towns, NYS					
DEC).					

NYSDEC - New York State Department of Environmental Conservation

NYSDOS - New York State Department of State

FL-LOWPA- Finger Lakes/ Lake Ontario Watershed Protection Alliance

OCDPW - Ontario County Department of Public Works

OCPD – Ontario County Planning Department

CCE - Cornell Cooperative Extension of Ontario County

OCSWCD – Ontario County Soil and Water Conservation District

G/FLRPC - Genesee/ Finger Lakes Regional Planning Council

HVA - Honeoye Valley Association

HLWTF – Honeoye Lake Watershed Task Force

FLLT - Finger Lakes Land Trust

FLCC - Finger Lakes Community College

**MUNI-Municipalities** 

## **IMPLEMENTATION STRATEGIES**

## **Intergovernmental Coordination**

Effective partnerships are based on good information and educational efforts. Cooperation requires that the parties have a knowledge of why, how, when and where to cooperate, which can only be gained from shared information and communication. Mutual trust is necessary to make partnerships work, and trust can only be earned. To even consider the management of a complex ecosystem like a watershed or lake, it is necessary to foster a cooperative partnership approach. No single entity manages Honeoye Lake or the watershed for its numerous stakeholders.

There could be no HLWMP without the support of town, county, and state governments. In the formation of the Honeoye Lake Watershed Task Force in 1998, municipal governments stepped forward to exercise their powers to regulate land use and perform other functions for the improved health, safety and general welfare of their citizens.

## Land Use Regulations

Honeoye Lake and its watershed are located in six municipalities, each with its own set of land use regulations. Thus, for the sake of good management, it is necessary to foster cooperation, participation, communication, and, to the extent possible, uniform regulations. Management of Honeoye Lake and its watershed will require the efforts of many levels of government, agencies, organizations, groups, and citizens working together in partnership.

For the purpose of water quality protection, better coordination among the municipalities in land use regulations is important. Attention needs to be paid to the shoreline of Honeoye Lake, which is already densely populated and a likely source of water quality problems. Establishing a joint committee of planning board members from watershed towns to review land use regulations in their towns and make recommendations for improved water quality protection is recommended.

## **Education Approach**

Many years of concentrated efforts have been spent to protect Honeoye Lake and improve its water quality. Many of these efforts concentrated on the necessary role of education in the process. Indeed, education is the motivating force for all sorts of social improvements including environmental protection. Educational efforts have been aimed at citizens and governmental officials.

## Scientific Approach

Watershed management efforts must have a solid scientific basis, including the analysis of water quality problems, selection of remedial actions, and the analysis and evaluation of results. Before actions are recommended or taken, a scientific analysis of the problems must be performed. Solutions must be tailored to target problems as specifically as possible and to avoid unintended consequences. Comprehensive analysis is needed in complex systems, such as lakes and watersheds. Sufficient data and an accurate picture of the interrelationship of various factors must be researched.

The Honeoye Lake Watershed has been intensively studied for at least three decades, but information gaps exist. In recent years, scientific studies have intensified in certain areas of interest: sediments, internal and external nutrient loading, water chemistry, land use, macrophytes, phytoplankton and the impacts of various management options.

## Monitoring

A final step in implementing a watershed management plan is assuring the quality of the actions by setting benchmarks to monitor success/failure. It is recommended that the HLWMP establish a "trophic target" like that used in the Irondequoit Basin. A trophic index is a measure of a lake's biological productivity and is determined from measurements of nutrient levels, water clarity, and chlorophyll-a levels. With it, the Honeoye Lake Watershed Task Force will be able to chart the lake's progress toward a better trophic state.

Monitoring progress is important for measuring the effectiveness of programs, selecting new directions, and ensuring accountability to the public. If goals are not being met, current priorities will have to be adjusted. Benchmarks set for the reduction in the priority pollutants are measurable steps on the way to the goal of improving the quality of Honeoye Lake's water.

Yearly reviews by the participating municipalities in the Honeoye Lake Watershed Task Force will be used in conjunction with reports from the monitoring program to ensure that public expenditures are having the proper effect. The HLWMP should be reviewed annually and amended as necessary.

## Staffing

The watershed management plan is a compilation of technical information to guide future actions. The collection of tasks has various characteristics: stand-alone, sequential, immediate, long term, technical, educational, planning, discrete and continuing. In reviewing the list of actions, the project sponsors must decide the best means to accomplish them. In some cases, only agency employees, trained technicians or knowledgeable consultants can complete the tasks. In other cases, volunteers may be able to accomplish tasks if they are sufficiently trained and organized. If the HLWMP is to be carried out in a timely manner, it is clear from the list of tasks that it cannot be accomplished solely on a volunteer basis. A part-time employee acting as a Watershed Manager to work with the HLWTF may be a viable option

### Financing

A sample budget has been constructed to show an approach to funding the highest priority actions items.

Project Financial Needs for Five Years	
Stream and Lake Sampling	100,000
Purchase New Harvester	120,000
Harvesting Operating and Maintenance	400,000
Part-time employee @ \$20,000/ year for 5 years	100,000
Assorted remedial actions @ \$10,000/year for 5 years	50,000
Total for 5 years	770,000
Potential Funding for Five Years	
Canadice and Richmond	370,000
NYS Aid to Localities- FL-LOWPA	125,000
Volunteer Services	55,000
Honeoye Lake Watershed Task Force	30,000
Ontario County Water Resource Council	20,000
Ontario County Board of Supervisors	20,000
Additional Grants	<u>150,000</u>
Total for 5 years	770,000
-	

## SUMMARY CONCLUSION

As described in this document there is extensive scientific data on Honeoye Lake and its watershed. This will be used to support scientifically sound measures to protect and improve the lake's water quality. There are a few gaps in the scientific data which will be addressed by instituting new monitoring programs such as a tributary sampling program and a survey of streambanks to determine the extent of their contribution in supplying nutrients to the lake. In addition, regular water quality monitoring will continue to measure the effectiveness of the implementation of the lake protection action items recommended in this watershed plan.

Over 70 action items are recommended to address all existing and potential threats to lake water quality. Of these 20 have been assigned a high priority and will be acted upon in the next couple of years, as funds allow. Most of the high priority action items are related to prevention of nutrient enrichment of the lake, which promotes weed growth and algae blooms. The techniques used to address all action items include education, land use regulations, and structural and non - structural control actions.

The magnitude of this effort over the next five years to implement the high priority action items is of the order of <sup>3</sup>/<sub>4</sub> of a million dollars and will require a part time watershed manager, extensive volunteer efforts, governmental agency assistance, and contract work to accomplish the objectives of the plan.

Accomplishing the objectives of the plan will require the cooperative efforts of all towns in the watershed in addition to state and county agencies, educational institutions, and private non-profit organizations. The HLWTF will manage the process and on an annual basis review priorities and develop an annual workplan. It is expected that grants will be obtained to finance many of the action items, in addition to the financial support from the county and towns.

Working on the action items identified in this watershed plan will go a long way toward accomplishing the objectives of the Honeoye Lake Watershed Plan.

- To improve the water quality of Honeoye Lake
- To improve the quality of water resources in the Honeoye Lake Watershed
- To protect the Honeoye Lake Watershed's natural resources
- To identify challenges and barriers to water quality protection and to suggest means to overcome them
- To protect the high quality of life enjoyed by residents of the Honeoye Lake Watershed
- To improve water-dependent recreational opportunities
- To retain and attract business and improve local economic development opportunities
- To consider economic, social, and other incentives for water quality protection

## **REFERENCE MAPS & TABLES**

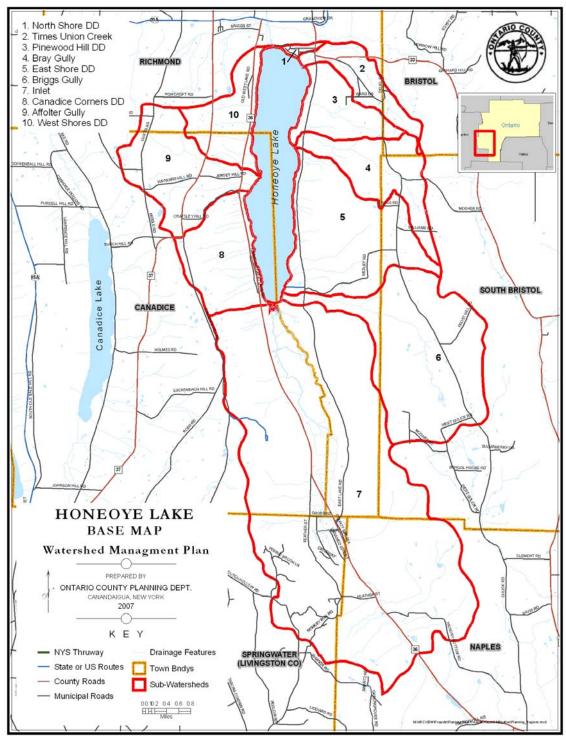


FIGURE 2 Honeoye Lake Subwatersheds

## HONEOYE LAKE WATERSHED STATISTICS

Watershed Width Watershed Length Watershed Area	4.25 mi. 10.9 mi. 38.3 sq. mi.	6.8 km. 17.4 km. 99.1 sq. k	cm.	24,497	acres
Sub-watersheds		A	Area (a	cres)	
1	North Shore D		64	,	Direct Drainage
2	Times Union C	reek 6	551		0
3	Pinewood Hill		332		
4	Bray Gully		165		
5	East Shore DD		387		
6	Briggs Gully	,	40		
7	Inlet		676		
8	Canadice Corn				
9	Affolter Gully		585		
10	West Shore DI	-	919		
Total Land Area				22,692	
Lake Area				1,805	
Total Watershed Area				24,497	
Mean Annual Precipitation	34.6 in.	. 1	993-20	006	
Mean Annual Temperature	47.7 F	1	993-20	006	
Coldest Month (January)	24.5 F	1	993-20	006	
Warmest Month (July)	69.8 F	1	993-20	006	
Growing Season	140-170 days d	lependent o	on elev	vation	
Population	1930	823			
	1970	1276			
	1980	1837			
	2005	2772			
r Public Lands					acres

Major Public Lands	acres
<ul> <li>Cumming Nature Center (Rochester Museum and Science Center)</li> </ul>	914
<ul> <li>NYS Parks' Harriet Hollister Spencer State Recreation Area</li> </ul>	696
<ul> <li>NYSDEC Honeoye Inlet Wildlife Management Area</li> </ul>	2454
<ul> <li>Finger Lakes Community College's Muller Conservation Field Station</li> </ul>	50
<ul> <li>The Nature Conservancy's Muller Boy Scout Reservation</li> </ul>	164
<ul> <li>Finger Lakes Land Trust's Wesley Hill Preserve</li> </ul>	<u>360</u>
Total Public Lands	4,638

## FIGURE 3- Honeoye Lake Watershed Statistics

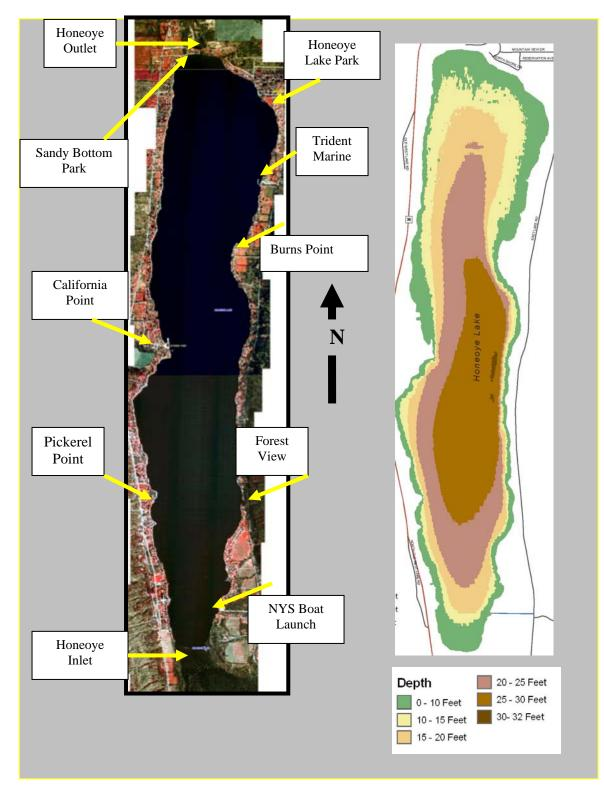
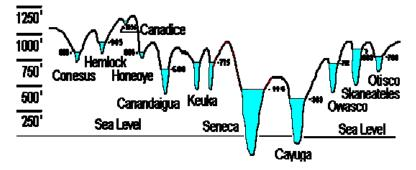


FIGURE 4- Honeoye Lake Infrared Photo and Bathymetric Map

Maximum length	4.1 miles	6.6 km	
Maximum width	0.88 miles	1.42 km.	
Mean width	0.67 miles	1.08 km.	
Shoreline length	10.6 miles	17.06 km.	
Surface area	2.82 sq. mi.	7.32 sq. km.	1,805 acres
Maximum depth	30.4 ft.	9.2 meters	
Mean depth	16.1 ft.	4.9 meters	
Volume	9.2 billion gal.	$34.8 \text{ million m}^3$	
Hydraulic retention time	292-352 days		
Lowest level (1985)	802.20 ft.	244.51 n	n. 1971-2006
Mean annual minimum level	802.81 ft.	244.70 n	n. 1971-2006
Mean level	803.45 ft.	244.89 n	n. 1971-2006
Mean annual maximum level	804.68 ft.	245.27 n	n. 1971-2006
Highest level (1972)	806.49 ft.	245.82 n	n. 1971-2006
Major Tributaries	Honeoye Inlet		
	Briggs Gully		
	Bray Gully		
	Affolter Creek		

#### COMPARATIVE DEPTHS AND LEVELS OF THE ELEVEN FINGER LAKES



Honeoye Lake Depth Contours				
Depth	Lake Area inside			
	depth contour (acres)			
0	1805			
5	1338			
10	1245			
15	1095			
20	870			
25	474			
30	11			

#### **Deepest Location**

Latitude: N42.75107 degrees Longitude W77.50753 degrees

## **FIGURE 5- Honeoye Lake Statistics**

Finger	Max Depth	Area	Volume
Lake	(m)	(km2)	$(10^6 \text{ m}^{3)}$
Conesus	18.0	13.7	156.8
Hemlock	27.5	7.2	105.9
Canadice	25.4	2.6	42.6
Honeoye	9.2	7.3	34.8
Canandaigua	83.5	42.3	1,640.1
Keuka	55.8	47.0	1,433.7
Seneca	198.4	175.4	15,539.5
Cayuga	132.6	172.1	9,379.4
Owasco	54.0	26.7	780.7
Skaneateles	90.5	35.9	1,562.8
Otisco	20.1	7.6	77.8